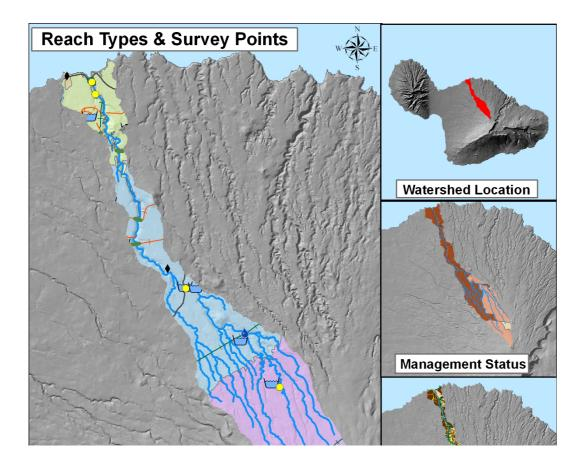

## Ha'iku Streams





Māliko Gulch, Maui





Maliko Stream (L.-top) aerial view showing Maliko stream entering Maliko Bay (L.-bottem) DAR map of stream survey points (R.-top) aerial of Maliko stream leading to Maliko Bay Kanemoe'ala Stream (L.) & Kuiaha stream/Puniawa Bay (R) aerial view from 1990's when pineapple still planted









Kanemoeala stream- spring fed. (L-top) trail to stream (L- bottom) extensive limu beds in ocean off stream (R-top) stream meandering towards ocean

## Puniawa Bay/West Kuiaha stream/"K-Bay"





(L.-top) W. Kuiaha stream- small flow into ocean

(L.-bottom) W. Kuiaha-view more upstream

> (R.-top) net fisherman at Kuiaha Bay


(R-bottom) winter surf break Kuiaha Bay





## Pilale Bay- Halehaku Stream-Kakipi Gulch-March 2005





## Halehaku stream March 2005

(L-top) stream entering ocean
(L-bottom) winter surf in bay
(R-middle) view of bay from trail head

